

Welcome to the Heart of Unley!



Find out what's on in Unley

ATTAINTS .

A MANAMANA AND A MANAMANA

68

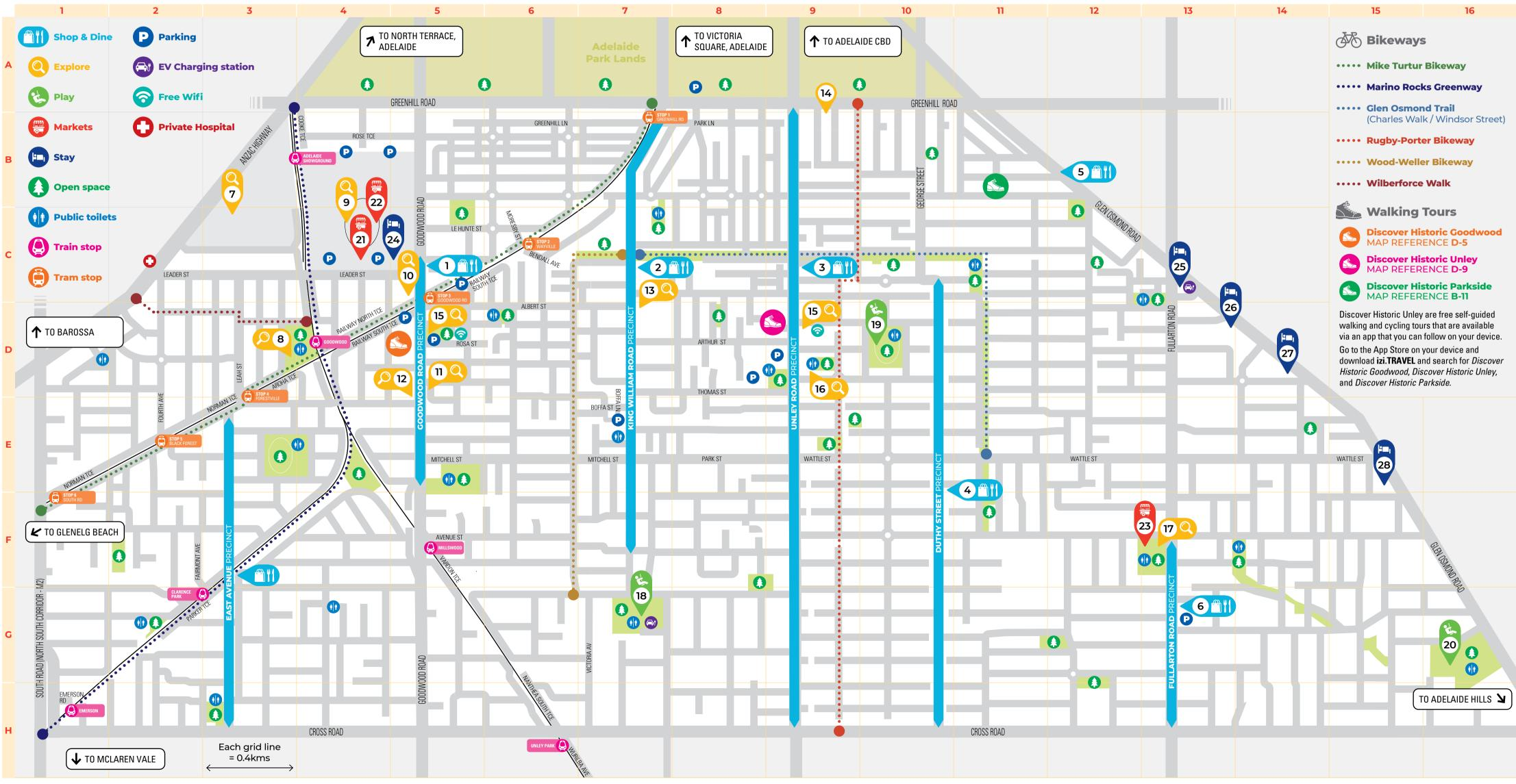
Follow us on socials - City of Unley Facebook: facebook.com/unleycouncil Instagram: instagram.com/cityofunley LinkedIn: linkedin.com/company/unley What's On

www.unley.sa.gov.au/Events-directory A Guide to Parking in Unley

www.unley.sa.gov.au/files/assets/ public/v/1/bins-pets-and-parking/parking/ a-guide-to-parking-in-unley-web.pdf







Shop & Dine

Coodwood Road MAP REFERENCE **C-5** TO **E-5**

goodwoodroad.com.au

Laid-back Goodwood has an alternative vibe, with quirky shops selling offbeat fashion and New Age trinkets, alongside organic cafes and unpretentious Thai and Korean eateries. The 1941 Capri Theatre has a Wurlitzer organ and screens new movies and cult classics. Adelaide Showground hosts expos and events, plus a Sunday farmers' market, with street food vendors and produce including South Australian wines.

2 King William Road MAP REFERENCE A-7 TO F-7

kingwilliamroad.com.au

Indulge in food+wine, shop home+fashion boutiques, spoil yourself at our beauty salons & enjoy our village lifestyle.

3 Unley Road MAP REFERENCE A-9 TO H-9

onlyunleyroad.com.au Unley Rd is made up of over 400 specialist, independent,

family-run shops, restaurants, cafes and professional services located just 5 minutes from the Adelaide CBD.

4 Duthy Street MAP REFERENCE F-10

ON STREET

facebook.com/duthystreettraders

With its city-fringe location, Duthy St is a precinct to discover and explore. Wander the tree lined street and find a variety of shops, cafes, bustling bakeries, neighbourhood butchers and restaurants clustered along the street. Stop and enjoy the pocket parks, at Fairford St and Clifton St, along your way and keep it local while supporting the businesses and community.

5 Glen Osmond Road MAP REFERENCE **B-12**

Discover the vibrant energy of Glen Osmond Rd, a fusion of quaint cafes and boutique shops. Explore the fascinating heritage buildings, and indulge in a culinary adventure at the array of diverse eateries. Whether you're seeking a leisurely stroll or a shopping spree, Glen Osmond Rd invites you to experience the essence of Adelaide's unique character.

Highgate Village on Fullarton Road 6 MAP REFERENCE F-13 TO H-13

destinationhighgate.com.au

Highgate Village offers customers over 50 specialty shops with easy and convenient parking in a relaxed atmosphere. Uncover shopping, dining, hair & beauty, fitness, medical, pet services, and more in one convenient location. Whether you just need to pop in to grab the essentials, book your appointments, or shop 'til you drop – we have it all. Surrounded by peaceful parks and

gorgeous greenery, there's always something to explore. This family-friendly destination is perfect for couples, kids, the elderly, or those just looking for some time to relax.

Destination Highgate is an initiative by the Fullarton Rd South Traders Association Inc.

Q Explore

Army Museum of South Australia MAP REFERENCE C-3

Anzac Highway, Keswick SA 5035

amosa.org.au

Located at historic Keswick Barracks on ANZAC Highway, the Army Museum of South Australia (AMOSA) was established in 1992 when a need to collect and preserve our military history was recognised. Built in 1912, what was originally a stables building is now home to the Museum galleries. Several other buildings around the base also support the Museum, offering facilities such as general storage, light engineering, library and archival capacity.

8 Unley Swimming Centre MAP REFERENCE D-3 (i lit

- Ethel Street, Forestville SA 5035
- unley.sa.gov.au/Unley-Swimming-Centre

The Unley Swimming Centre is a community operated facility that offers a large array of programs and activities for all ages and abilities to enjoy, including swim school, private lessons, birthday parties, aquarobics, yoga, swim fit and swim clubs.

9 Adelaide Showground MAP REFERENCE C-4

Goodwood Road, Wayville SA 5034 adelaideshowground.com.au


The Adelaide Showground is a leading events and meetings business that provides worldclass service at a world-class venue. Host to many of Adelaide's most popular events, including the Royal Adelaide Show, Adelaide Farmer Market and more. Visit the website for upcoming events.

10 Suburban Brew MAP REFERENCE **C-5**

96 Goodwood Rd, Goodwood SA 5034 thesuburbanbrew.com.au

The Suburban Brew is all about bringing people together to enjoy each other's company whilst sharing a beer. The original Goodwood Taproom provides a relaxed industrial space that showcases beer and delicious Detroit style Pizza.

11 **Capri Theatre** AP REFERENCE D-5



141 Goodwood Rd, Goodwood SA 5034 capri.org.au

The Capri Theatre is a heritage-listed cinema in Goodwood, built in the Art Deco style in 1941. It was formerly called the New Star Theatre, Goodwood Star, New Curzon, and Cinema Capri. It is owned by and is home to the Theatre Organ Society of Australia.

Goodwood Theatre and Studios 12 AP REFERENCE **D-5**

166 Goodwood Rd, Goodwood SA 5034 goodwoodtheatreandstudios.com.au

Goodwood Theatre & Studios is an inclusive, vibrant, and versatile premier performance venue that encourages artistic participation and supports the cultural diversity and future of South Australian Arts.

Tomich Wines Cellar Door 13

87 King William Rd, Unley SA 5061

tomich.com.au

P

Enjoy a guided wine tasting of our award winning Tomich wines accompanied by seasonal cheeses.

Haigh's Chocolates – Factory and Tours MAP REFERENCE B-9

154 Greenhill Road, Parkside SA 5063 haighschocolates.com.au

The iconic Haigh's retail store, Visitor Centre and original factory site are located on the fringe of Adelaide's parklands. View up close the artisan techniques used by our team of chocolatiers to handcraft our exceptional range of chocolates. Haigh's free guided tours operate during store trading hours, Monday to Saturday, except for public holidays.





🖕 Play



Unley Library MAP REFERENCE **D-9** 181 Unley Road, Unley SA 5061 **Goodwood Library** MAP REFERENCE D-5 101 Goodwood Road, Goodwood unley.sa.gov.au/Unley-Libraries

Access over 130 libraries across the state, order the latest books, magazines, music or films on your phone, or come in and enjoy our educational programs for people of all ages. Our libraries are places to learn, connect and be entertained.

16 Unley Museum MAP REFERENCE **D-9**

80 Edmund Ave, Unley SA 5061 unley.sa.gov.au/Unley-Museum

Discover Unley's past and present in our multiaward winning museum. Changing exhibitions of history, art and contemporary topics are interactive, intriguing and fun for all ages. Look out for our tours, talks and programs for kids and adults. There are five gallery spaces, a research centre, a library and more than 12,000 photographs and objects in our collection.




411 Fullarton Road, Fullarton SA 5063 unley.sa.gov.au/Hughes-Gallery

We are sometimes open on Saturday and Sunday, but only if the exhibiting artist is in attendance. Please call us to enquire beforehand. The Hughes Gallery, located inside the Fullarton Park Community Centre, offers new, emerging and established artists the opportunity to show their work in the same space as some of Australia's leading artists.



Addiscombe PI, Unley Park SA 5061 unley.sa.gov.au/Heywood-Park

Home to the last remaining Grey Box gum trees on the Adelaide plains, some of which pre-date European settlement, 2 separate play areas, and a Mini Ninja course designed for ages 10 - 14. In addition, the area provides a new fitness-based activity hub for all to utilise.



Trimmer Terrace, Unley SA 5061 unley.sa.gov.au/Unley-Oval

Unley Oval is a multi-use stadium in Unley, home ground for the Sturt Football Club in the SANFL, South Australian Grade Cricket League matches, and hosts AFL Women's matches. There is a playground, BBQ and picnic settings, drinking fountain, open grass area, public toilets, natural shade, sports oval and cricket nets.



Glen Osmond Rd, Myrtle Bank SA 5064 unley.sa.gov.au/Ridge-Park

Skateboard Park in Myrtle Bank with a playground, fitness equipment, picnic settings and BBQ, tennis courts, open grass area, nature play and natural shade.

Bikeways



Mike Turtur Bikeway

The trail is named after a local cyclist, Michael Turtur, who competed in the Olympic Games and three Commonwealth Games winning a total of five medals. The trail is a shared use trail, for cyclists and walkers. The trail is a bitumen surface, wide and flat. The trail is suitable for people with mobility access, including wheelchairs, prams and cyclists.

Marino Rocks Greenway

Glen Osmond Trail (Charles Walk / Windsor Street)

Rugby-Porter Bikeway Wood-Weller Bikeway Wilberforce Walk

Walking Tours



unley.sa.gov.au/Walking-Tours

Grab your walking shoes or your bike and go discover our city! A suite of free self-guided walking and cycling tours are available via an app, including Discover Historic Goodwood, Discover Historic Unley, and now Discover Historic Parkside.

Markets

21 Gilles at The Grounds MAP REFERENCE C-4

South Blvd, Wayville SA 5034 gillesatthegrounds.com.au Monthly indoor market at a show ground with stalls selling crafts, vintage & collector items & food.

Over Showground Rose Tce, Wayville SA 5034

from farmers and producers.

Fullarton Market MAP REFERENCE F-13

facebook.com/FullartonMarket selection of goods on offer.

E Stay

24	Caravan I
25	🤗 38 Leade
	Signal States (1997) (1997) (1997) (1997) (1997) (1997) (1997) (1997) (1997) (1997) (1997) (1997) (1997) (1997) (1997) (1997) (1997) (1997) (1997) (1997) (1997) (1997) (1997) (1997) (1997) (1997) (1997) (1997) (1997) (1997) (1997) (1997) (1997) (1997) (1997) (1997) (1997) (1997) (1997) (1997) (1997) (1997) (1997) (1997) (1997) (1997) (1997) (1997) (1997) (1997) (1997) (1997) (1997) (1997) (1997) (1997) (1997) (1997) (1997) (1997) (1997) (1997) (1997) (1997) (1997) (1997) (1997) (1997) (1997) (1997) (1997) (1997) (1997) (1997) (1997) (1997) (1997) (1997) (1997) (1997) (1997) (1997) (1997) (1997) (1997) (1997) (1997) (1997) (1997) (1997) (1997) (1997) (1997) (1997) (1997) (1997) (1997) (1997) (1997) (1997) (1997) (1997) (1997) (1997) (1997) (1997) (1997) (1997) (1997) (1997) (1997) (1997) (1997) (1997) (1997) (1997) (1997) (1997) (1997) (1997) (1997) (1997) (1997) (1997) (1997) (1997) (1997) (1997) (1997) (1997) (1997) (1997) (1997) (1997) (1997) (1997) (1997) (1997) (1997) (1997) (1997) (1997) (1997) (1997) (1997) (1997) (1997) (1997) (1997) (1997) (1997) (1997) (1997) (1997) (1997) (1997) (1997) (1997) (1997) (1997) (1997) (1997) (1997) (1997) (1997) (1997) (1997) (1997) (1997) (1997) (1997) (1997) (1997) (1997) (1997) (1997) (1997) (1997) (1997) (1997) (1997) (1997) (1997) (1997) (1997) (1997) (1997) (1997) (1997) (1997) (1997) (1997) (1997) (1997) (1997) (1997) (1997) (1997) (1997) (1997) (1997) (1997) (1997) (1997) (1997) (1997) (1997) (1997) (1997) (1997) (1997) (1997) (1997) (1997) (1997) (1997) (1997) (1997) (1997) (1997) (1997) (1997) (1997) (1997) (1997) (1997) (1997) (1997) (1997) (1997) (1997) (1997) (1997) (1997) (1997) (1997) (1997) (1997) (1997) (1997) (1997) (1997) (1997) (1997) (1997) (1997) (1997) (1997) (1997) (1997) (1997) (1997) (1997) (1997) (1997) (1997) (1997) (1997) (1997) (1997) (1997) (1997) (1997) (1997) (1997) (1997) (1997) (1997) (1997) (1997) (1997) (1997) (1997) (1997) (1997) (1997) (1997) (1997) (1997) (1997) (1997) (1997) (19977) (19977) (19977) (1997) (1997) (1997) (1997) (1997)
	Arkaba H 150 Glen
	Signal 8338 110
	The Sand

- **3379 0066**
- 27 **8267 1556**

28 284 Glen Osmond Rd, Fullarton SA 5063 **&** 8379 9797

22 Adelaide Showground Farmer's Market MAP REFERENCE C-4

adelaidefarmersmarket.com.au Multi-award winning Adelaide Showground Farmers Market has something for everyone with an array of events and promotions throughout the year to enjoy with family, friends or even on your own. With free entry every Sunday from 8.30am -12.30pm, buy seasonal South Australian produce direct

V Fullarton Park Community Centre Carpark, 411 Fullarton Rd, Fullarton SA 5063

Come along on the fourth Saturday of every month and visit the Fullarton Market. This food and artisan goods market offers a range of delicious food options, crafts, fruits and vegetables, handmade goods and more. Mingle with local producers, sample multicultural foods, and browse the large

Adelaide Showground Park MAP C-5 er St, Wayville SA 5034 Iotel MAP C-13 🔂 na ka, fullarton 5A 5053 **IS Motel** MAP D-13 **9** 198 Glen Osmond Rd, Fullarton SA 5063 **The Osmond Motel** and Apartments MAP D-14 **232 Glen Osmond Rd, Fullarton SA 5063** Fullarton Motor Lodge MAP E-15